

# **Durham Student Transportation Services**







Annual Report 2020-2021

# Table of Contents

CAO and Governance Committee Update	2
Governance Committee Members	3
Mission Statement	3
Vision Statement	3
2020-2021 Highlights	4
Route/Operator Statistics	4
Start-Up Communication	4
Student Safety Programs	5
COVID Shut Down and Preparations of School Re-opening	6
Rationale of Distance Measurement used by DSTS	7
Request to Review or Reconsider Transportation Arrangements	8
School Bus Weather Zones	9
Key Performance Indicators (KPI's)	10
Transportation Costs by Board	10
Transported Students by Board	11
Vehicle Utilization	12
Route Sharing and Vehicle Tiering	14
Average Ride Time	15

## CAO and Governance Committee Update

The 2020-2021 Durham Student Transportation Services (DSTS) Annual Report highlights DSTS' successes and ongoing initiatives as it continually strives to fulfill its mandate and improve the level of service to all transported students in Durham Region. DSTS continues to focus on providing safe and customer-service oriented services to and from school every day.

The 2020-2021 school year was unique for all stakeholders of DSTS. With the temporary provincial mandatory closure of all non-essential businesses including schools, DSTS staff and bus operators continued to work on annual route planning including numerous health and safety measures to respond to the pandemic and contribute to the safe re-opening of schools.

A few highlights from our 2020-2021 school year include:

- Routing and Technology continued to be a priority through the implementation of further mapping capabilities to address a growing region and enhance the accuracy of DSTS operations.
- Implementation of COVID-19 response plan that included changes to school bus operations, DSTS internal operations and all transported students.
- Creation and implementation of an online seating plan tool to assist with school bus loading and public health contact tracing efforts.
- Additional updates and enhancements to the School Bus Safety Training programs, including virtual training alternatives, provided to every elementary school for both the Durham District School Board and the Durham Catholic District School Board.
- Further emphasis on School Bus Safety including enhanced safety review of school bus stop locations including roadway conditions and assessments throughout the region.

## Governance Committee Members

Chair of the Board, DDSB

Chair of the Board, DCDSB

Director of Education, DDSB

Director of Education, DCDSB

Mission Statement

The Durham Student Transportation Services is committed to supporting the education of students by providing safe, equitable, effective and efficient transportation to its Member Boards.

#### Vision Statement

DSTS, with its partners, will enhance each student's school day by providing safe and customer service-oriented services to and from school every day.

# 2020-2021 Highlights

#### Route/Operator Statistics

DSTS has contract services with four bus operator companies. A total of 504 routes were contracted to the following bus operators:

- Century Transportation Ltd.
- Durhamway Bus Lines Inc.
- First Student Canada
- Stock Transportation Ltd.

#### Start-Up Communication

DSTS understands that today's stakeholders require many different communication options in order to stay informed of School Bus information for their students. DSTS offers the following communication tools to our schools and family community:

- Interactive Voice Relay System for both inbound and outbound communications.
- DSTS Website that has undergone multiple improvements and integrations with our transportation routing solution. Parents can log in using student info to view transportation data.
- Subscription services for Route delays. Parents can choose to receive email notifications when their student's route is running late. Over 5,200 parents have taken advantage of this service to date.
- Twitter, all delays and cancelations are posted to our twitter feed. DSTS currently has almost 4,300 followers and growing.

### Student Safety Programs

Student Safety is a paramount priority for DSTS. In 2020-2021 DSTS provided the following safety programs in a virtual format.

- The Safe Rider Program Buster the Bus (JK-3)
- The Rider Role Model Program (Grade 4-8)
- School Bus Evacuation Program (Available to all schools/grades)

The safety of transported students is the highest priority for DSTS. In all aspects of school bus service, from route planning and design through daily operations, safety is always the first consideration. As an extension of the classroom, students play a large role in contributing to safety of the bus. The same conduct expected by the school is also expected by the bus driver.



#### COVID Shut Down and Preparations of School Re-Opening

During the 2020-2021 school year, the Province of Ontario continued to make decisions on school re-opening and health and safety measures required by school boards and transportation consortia. In response, DSTS continuously planned and altered routes and operations to address all requirements.

DSTS with its' bus operators and bus drivers implemented all Durham Regional Public Health, School Board and Ministry of Education pandemic mandates including: Personal Protective Equipment for all staff, Vehicle cleaning requirements, bus capacity parameters, seating plans, alternating cohort transportation, and health and safety measures for students and bus drivers while on board the vehicle.

DSTS' route planning involved a full overhaul of all routes to address many of the pandemic mandates applied to school bus transportation. A school transportation delay of one week at the start of the school year was required to finalize all route planning, distribution of routes to bus operators/bus drivers and to ensure that DSTS had enough bus drivers to operate all required bus routes.



### Rationale of Distance Measurement used by DSTS

Durham Student Transportation Services (DSTS) uses Durham Regional digital maps that are imported into our routing software "Bus Planner". Distances are calculated through our routing software based on the walking properties set to each individual regional road segment. Walkability is managed by DSTS staff using geographic knowledge of the areas and database information obtained from the Region. The database shows all the sidewalks and pedestrian walkways within the Region. DSTS consistently reviews areas to ensure walkability and distance calculations are accurate. Accurate distance measurements are key to ensuring our walk policy is applied in a fair and consistent manner for all schools of the Durham District and Durham Catholic School Board students. In order to ensure consistency in distance measurement DSTS utilizes one measurement obtained from "Bus Planner".



#### Request to Review Bus Stop Location

DSTS is responsible for selecting bus stop locations within the service area in accordance with the walk to stop distance procedures. DSTS is not responsible for providing door to door transportation. Whenever possible, community collector stops are used.

DSTS maintains an average walk to stop distance of 400 meters to a maximum walk to stop distance of 800 meters where possible. The distance is calculated on DSTS geometrics software between the place of residence and the bus stop based on the shortest distance on a road network and may include municipal walkways. Generally, school bus stops will not be located in areas such as cul-de-sacs or deadend streets. DSTS does not enter private property and roads, such as long rural driveways, gated communities and townhouse/apartment complexes.

DSTS reserves the right to determine if the roadway is suitable for travel, given road conditions and necessary space requirements factoring in turning radius of large school vehicles. Parents may request a review of bus stop location through the DSTS website at <a href="https://www.dsts.on.ca">www.dsts.on.ca</a>

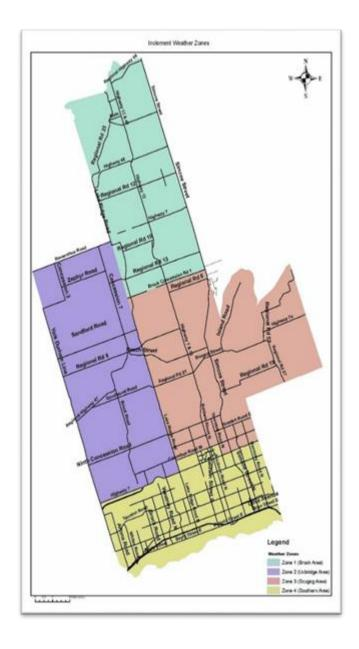
## Request to Reconsider Transportation Arrangements

Parents or guardians who may disagree with an application of the Transportation Policy can request a reconsideration of transportation arrangements. The process by which to file a request for reconsideration is outlined on the Durham Student Transportation Services website at <a href="https://www.dsts.on.ca">www.dsts.on.ca</a>.

Requests for reconsideration must be made in writing by a parent or guardian directed to the Chief Administrative Officer of DSTS. The request should include a detailed description of the situation and/or events. If the parent or guardian is not satisfied with the response from the Chief Administrative Officer, he or she may request reconsideration of the decision in writing to the Administrative Committee of DSTS. The Administrative Committee is responsible for ensuring that the school board approved transportation policy is applied correctly and consistently for all families. The Administrative Committee cannot overturn or amend the school board approved policy.

#### School Bus Weather Zones

For transportation purposes, the Durham Region has been divided into four zones outlined in the illustrated map. Depending on the location and type of weather occurrence, transportation may be cancelled for a specific zone. Any weather-related bus cancellations are announced in the early morning hours to local radio and TV stations. All cancellation information is also posted to the DSTS and School Board websites.

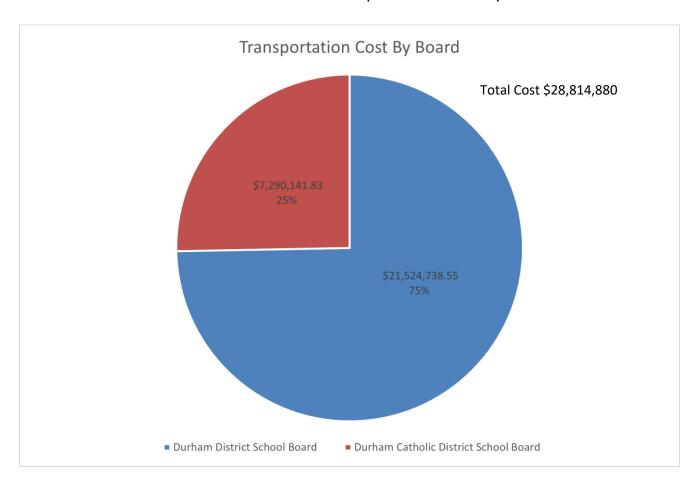


# Key Performance Indicators (KPI's)

Transportation KPI's contained within the report are based on data exported as of March month-end from the DSTS student transportation routing software Bus Planner. Student data is provided to DSTS through regular downloads from each board's student information system, PowerSchool.

#### Transportation Costs by Board

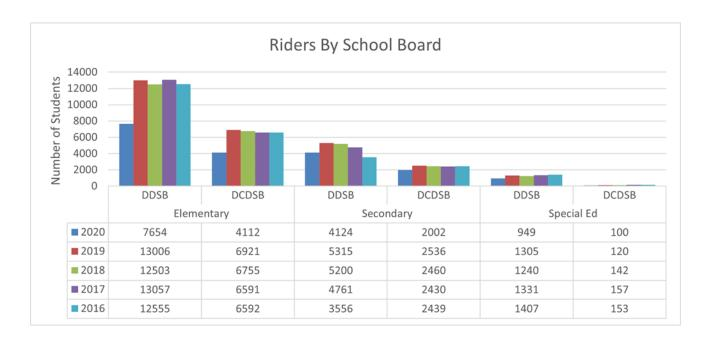
The chart below outlines the 2020-2021 transportation costs by member board:



<sup>\*</sup>Transportation costs only, administration costs are excluded.

## Transported Students by Board

In the 2020-2021 school year, DSTS transported at total of 18,941 students. The chart below outlines the number of students transported by member board by panel.

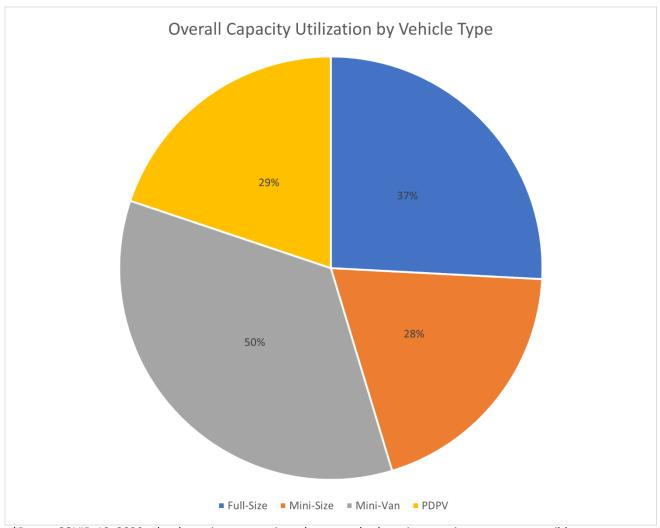




#### Vehicle Utilization

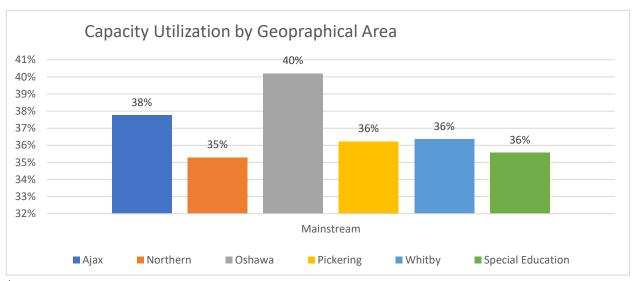
The vehicle utilization percentage indicates how efficiently each vehicle type is used. The calculation is based on the vehicle capacity divided by riders, total routes and vehicle types. Below is a graph that illustrates the capacity utilization by the entire route taking an average load of all the tiers on a given bus throughout the day and dividing it by the total capacity of the vehicle. Smaller vehicles including the 18 passenger, 6 passenger and wheelchair accessible provide service predominately to students with special needs. Given the specialized nature of this type of transportation, utilization rates are usually lower due to distance travelled to program and/or needs of the students.

The following graph outlines the capacity ratio by all vehicle types:



<sup>\*</sup>Due to COVID-19, 2020 school year is an exception where standard routing practices were not possible.

#### The next graph shows the breakdown by municipality for Mainstream students

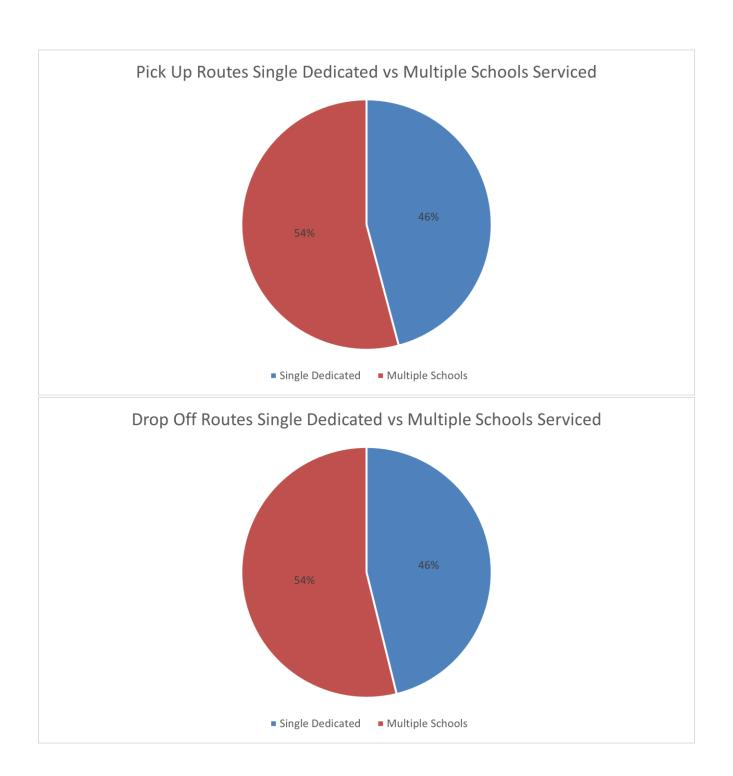


\*COVID-19 capacity parameters

## Route Sharing and Vehicle Tiering

Tiering and route sharing are approaches taken to maximize usage of a vehicle by sending a vehicle out on multiple runs or sharing the vehicle for multiple school locations. The following graphs illustrate the percentage of tiered or shared routes.

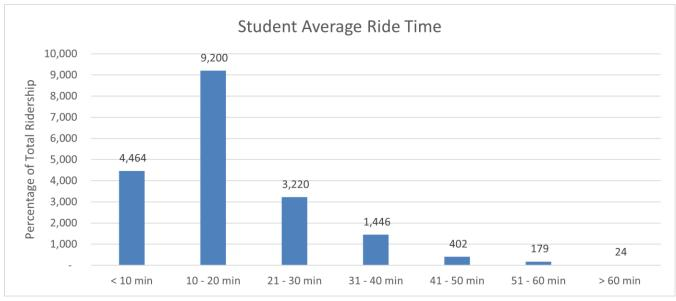


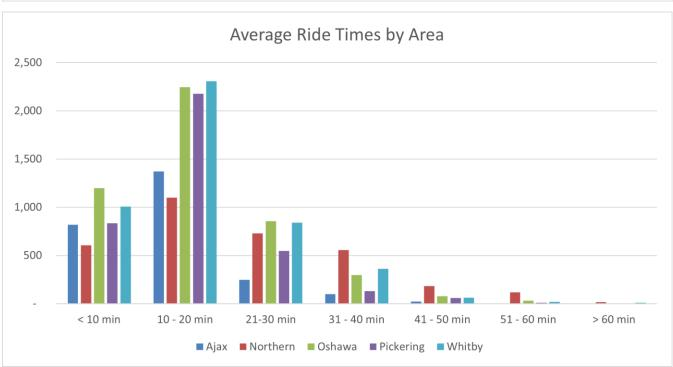


## Average Ride Time

DSTS operates under a maximum one-way ride time of 60 minutes wherever possible. Below is a breakdown of the average ride time for DSTS students. Most of the students ride less than 30 minutes, many of the longer rides are due to

## the location of the program from the residential address.







**Durham Student Transportation Services** 





#### **Contact DSTS:**

24 Hour Automated Info Line:

1-866-908-6578 **or** 905-666-6979

Office Line:

905-666-6395

Follow us on Twitter @DurhamSTS

